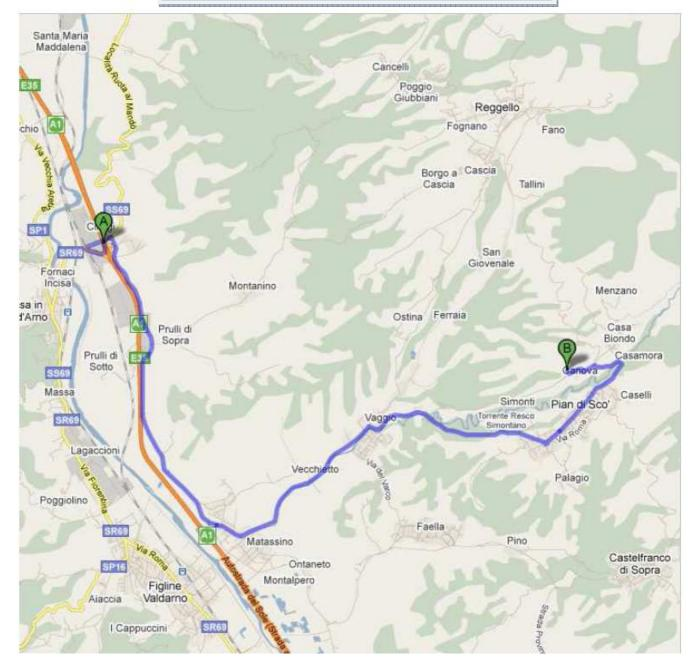
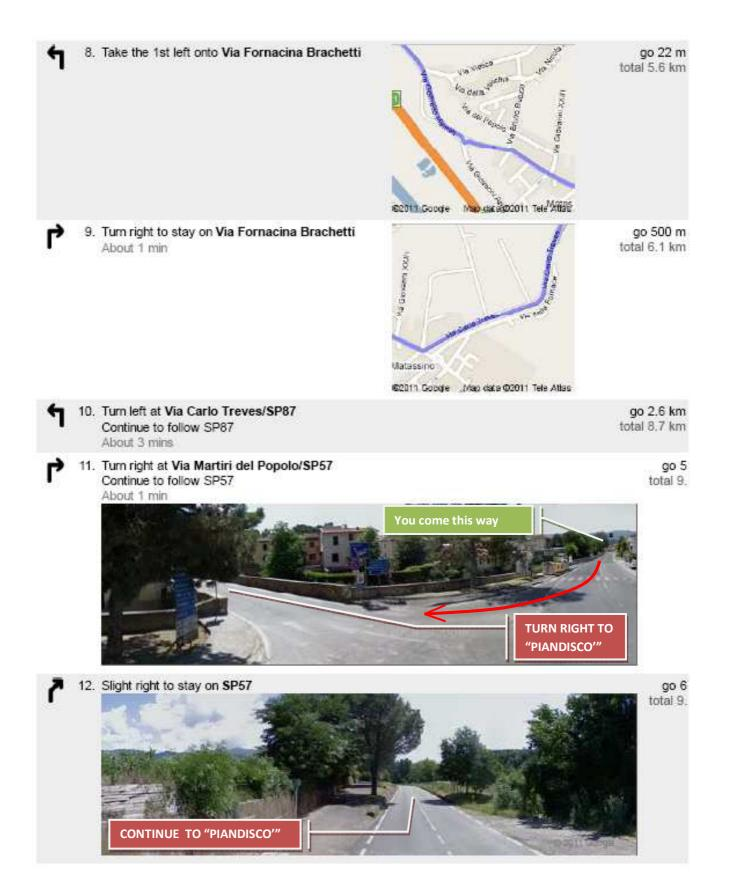
## ROAD MAP - PART ONE Starting from A1highway – Incisa Reggello Exit

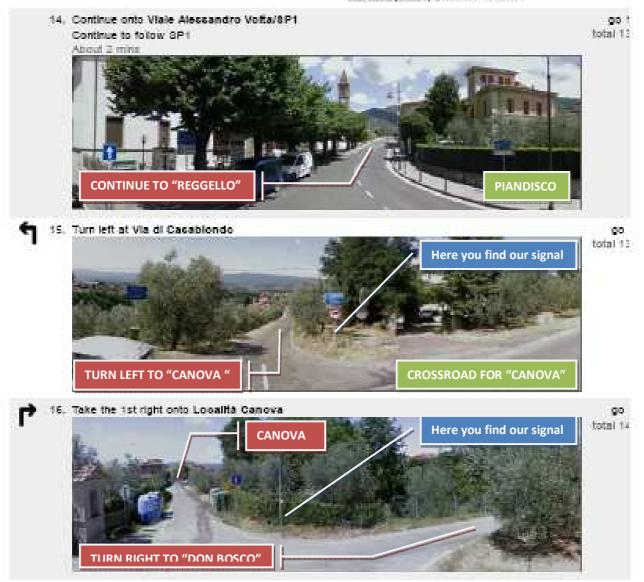


14.5 km - 22 min.









Don't enter in Canova but turn right and FOLLOW OUR SIGNALS Continue until you find a the little stone bridge on the right (watch our signal), turn right crossing the bridge, after 100 mt there is a dirt road, go ahead. Continue until there is a junction, you find a signal "Don Bosco", turn left towards Don Bosco. You can see the villa on the right with a green signal hung to the gate "II Casale"

> YOU ARE ALMOST ARRIVED ! WATCH THE FINAL ROAD MAP – PART TWO